

DC WATER OCCUPIED SITES

FORESTCITY

WASHINGTON, DC AUGUST 29, 2013

©2013 Shalom Baranes Associates, PC

PEDESTRIAN CIRCULATION

ANACOSTIA RIVERWALK TRAIL PRIMARY PEDESTRIAN CIRCULATION

SECONDARY PEDESTRIAN CIRCULATION

RETAIL ENTRANCE

RESIDENTIAL ENTRANCE

THEATER ENTRANCE

C POSSIBLE FUTURE LIGHT RAIL LINE

RIVERBOAT/WATER TAXI

METROBUS STOP

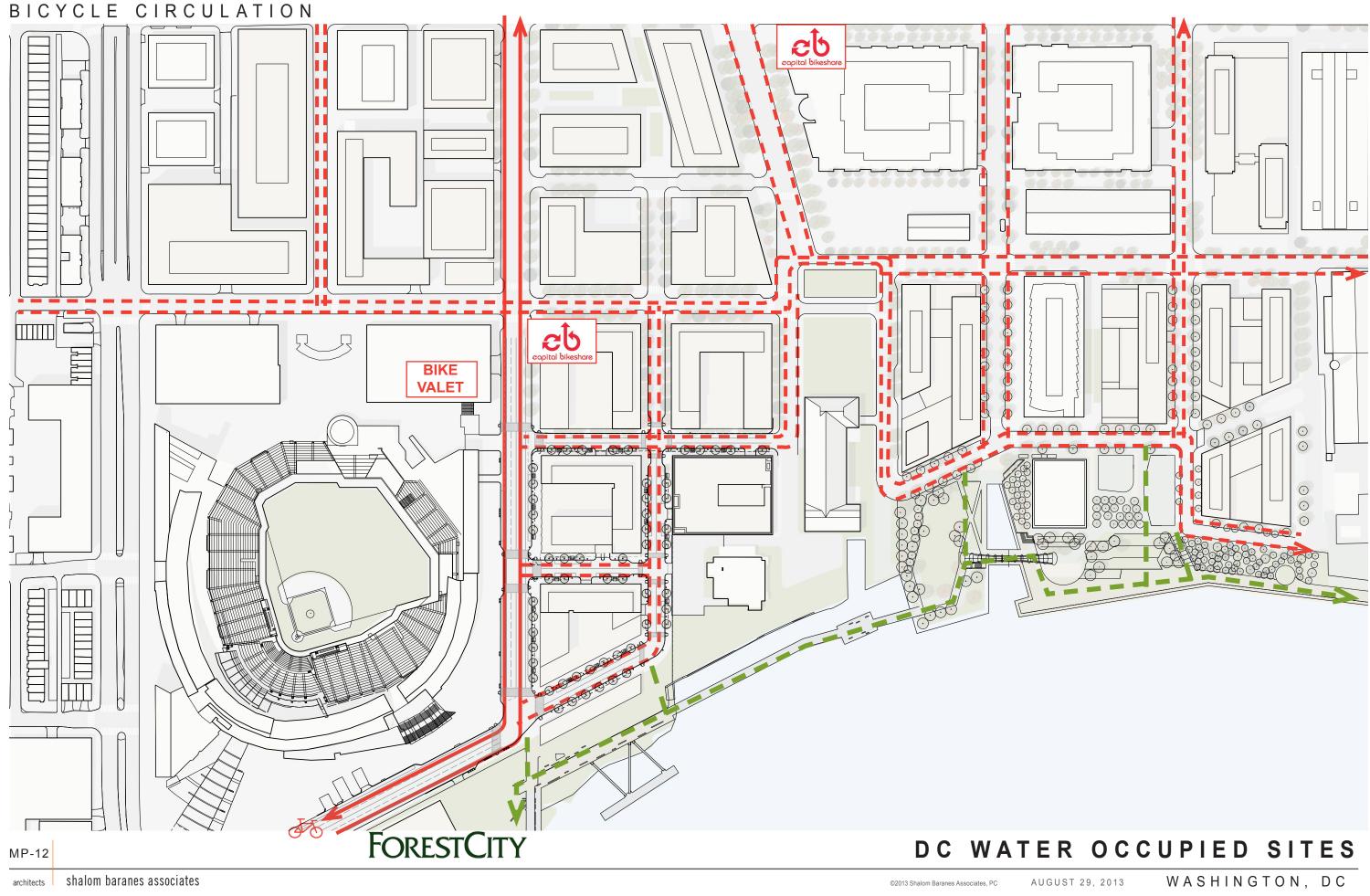
BUS

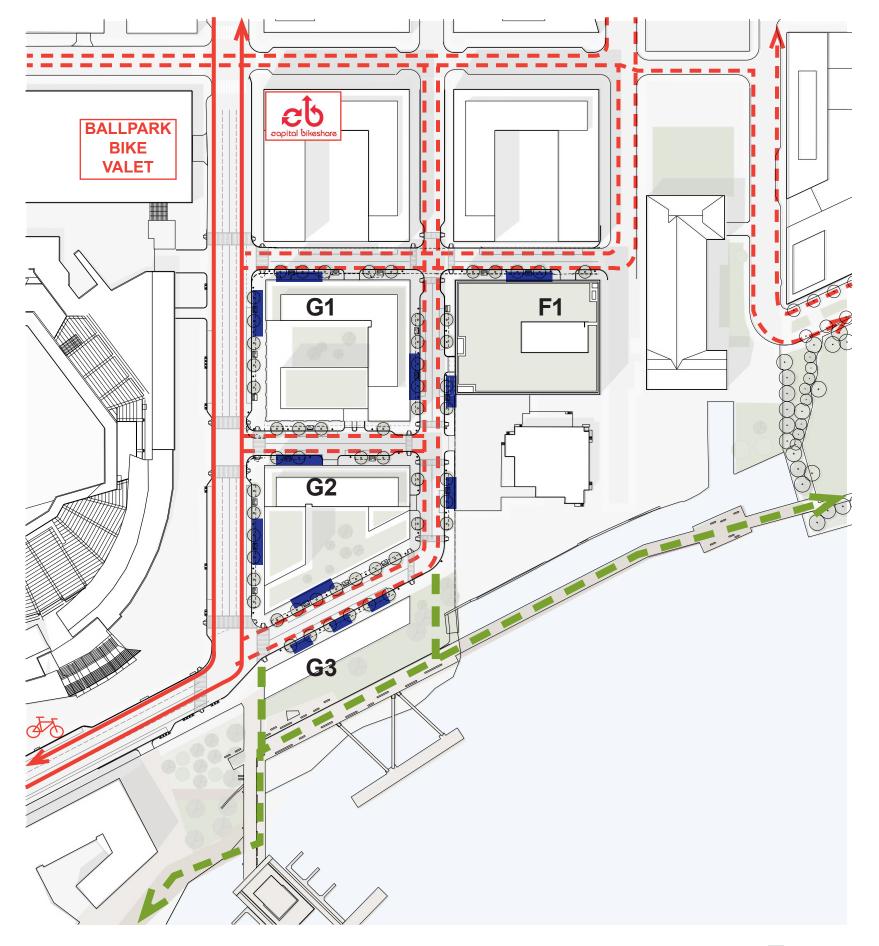
Μ

METRO STATION

RESIDENTIAL LOBBY

THE APPROVED SOUTHEAST FEDERAL CENTER (THE YARDS) MASTER PLAN IS SHOWN FOR ILLUSTRATIVE PURPOSES.







CU apital bikeshare

<u>NOTE</u>

THE APPROVED SOUTHEAST FEDERAL CENTER (THE YARDS) MASTER PLAN IS SHOWN FOR ILLUSTRATIVE PURPOSES.

DC WATER OCCUPIED SITES

WASHINGTON, DC AUGUST 29, 2013

©2013 Shalom Baranes Associates, PC

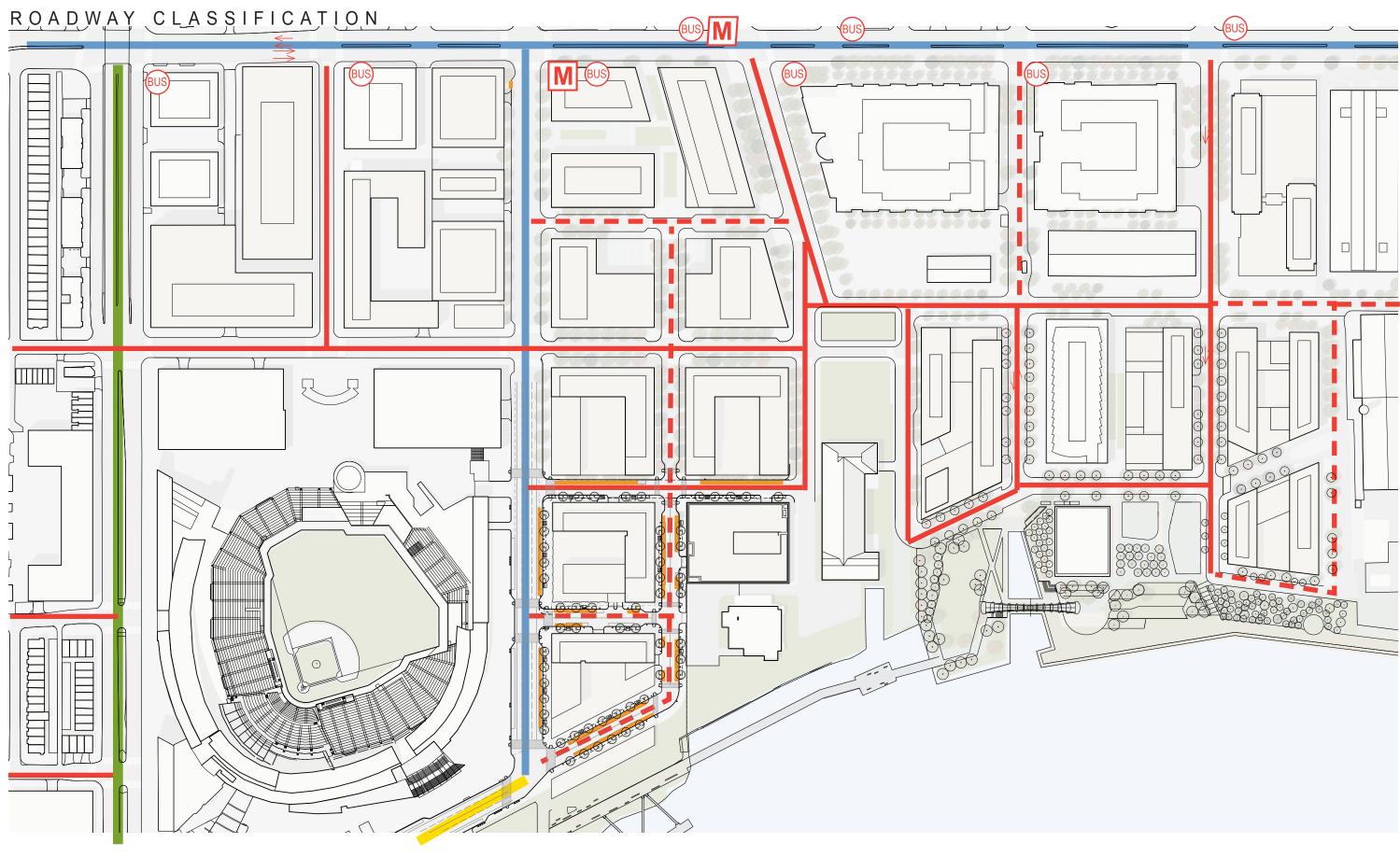
FORESTCITY

BICYCLE CIRCULATION

DEDICATED ON-STREET BIKE LANES SHARED ON-STREET BIKE LANES - ANACOSTIA RIVERWALK TRAIL

CAPITAL BIKESHARE STATION (EXISTING)

BIKE RACKS



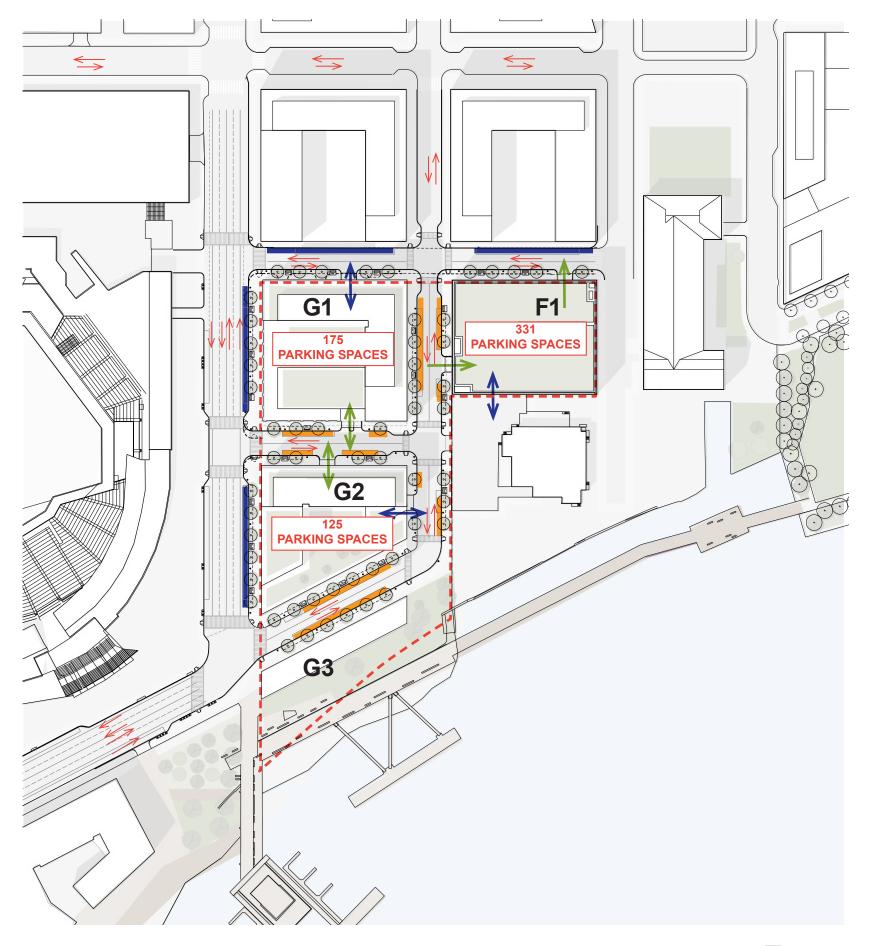
FORESTCITY

MP-14

DC WATER OCCUPIED SITES

AUGUST 29, 2013

WASHINGTON, DC







<u>NOTE</u>

THE APPROVED SOUTHEAST FEDERAL CENTER (THE YARDS) MASTER PLAN IS SHOWN FOR ILLUSTRATIVE PURPOSES.

THE NUMBER OF PROPOSED PARKING SPACES ON G1 & G2 ARE APPROXIMATE AND WILL BE DETERMINED WITH FUTURE SECOND STAGE PUD SUBMISSION(S). THE PARKING COUNT MAY VARY, DEPENDING ON THE FINAL DWELLING UNIT COUNT, BUT A MINIMUM OF ONE SPACE FOR EVERY TWO DWELLING UNITS IS ANTICIPATED.

DC WATER OCCUPIED SITES

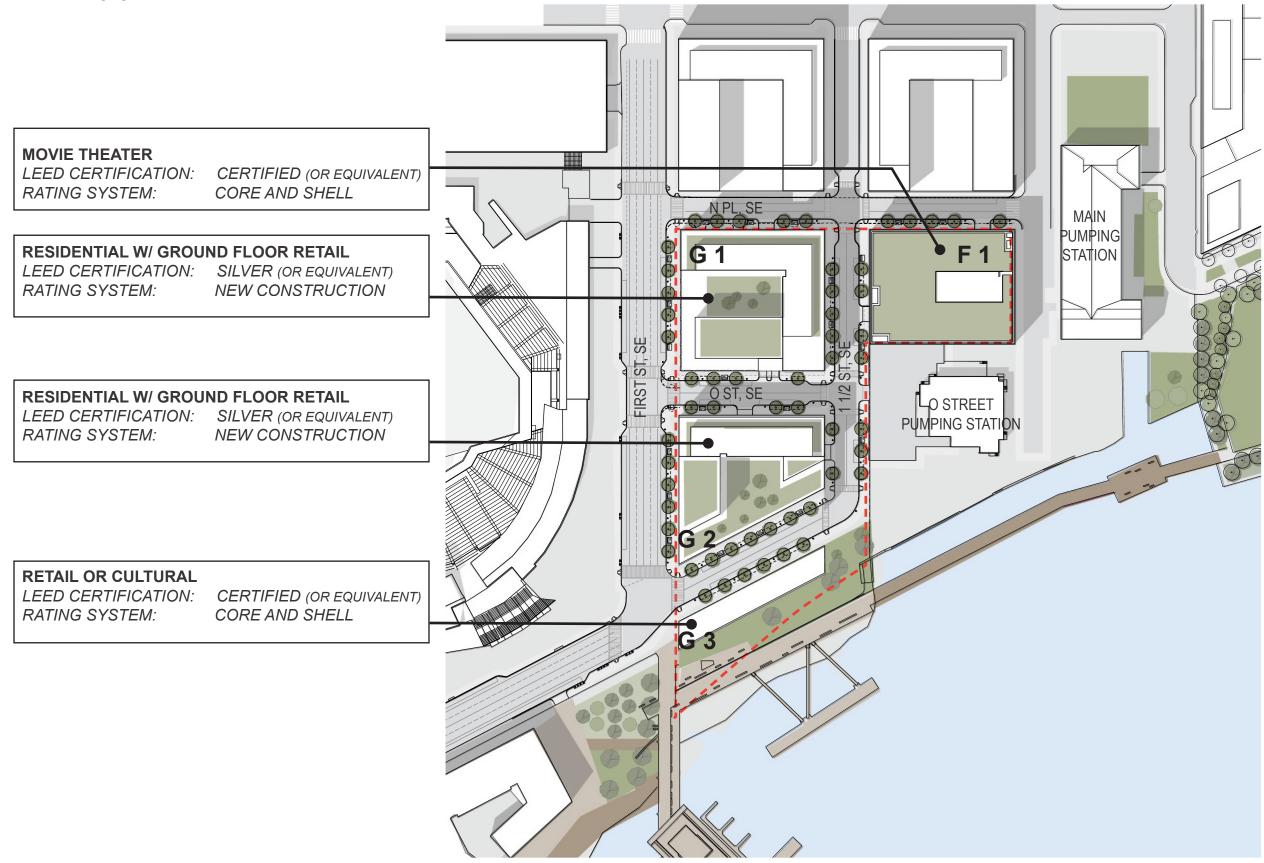
WASHINGTON, DC AUGUST 29, 2013

©2013 Shalom Baranes Associates, PC

FORESTCITY

PRIMARY ARTERIAL MINOR ARTERIAL COLLECTOR LOCAL PUBLIC LOCAL PRIVATE PRIVATE STREET PARKING PUBLIC STREET PARKING VEHICULAR LANE PARKING ACCESS LOADING ACCESS

LEED COMMITMENT



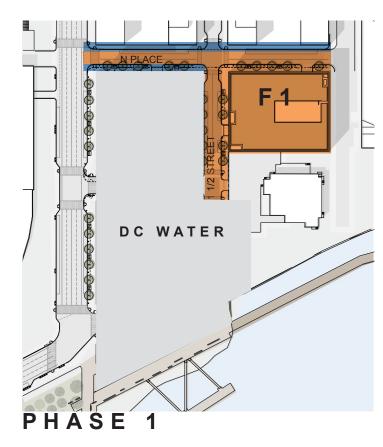


DC WATER OCCUPIED SITES

MP-16

AUGUST 29, 2013

WASHINGTON, DC

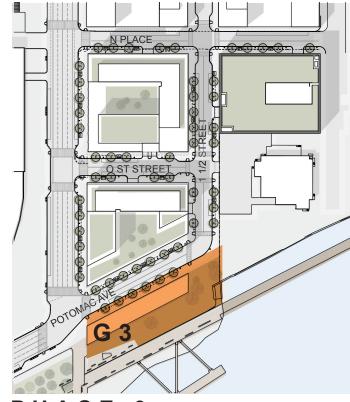


- NECESSARY IMPROVEMENTS TO GET F1 PARCEL OUT OF THE FLOODPLAIN
- N PLACE ROADBED AND SIDEWALK RECONFIGURATION AND TEMPORARY SIDEWALK ALONG REMAINING PORTIONS OF N PLACE SE
- CONSTRUCT F1 BUILDING
- FINAL SIDEWALK IMPROVEMENTS ADJACENT TO F1
- INTERIM RELOCATION OF DC WATER USES AND FACILITIES TO REMAINDER OF PUD SITE



PHASE 2

- NECESSARY IMPROVEMENTS TO GET F1 & G2
 PARCEL OUT OF THE FLOODPLAIN
- CONSTRUCT G1 & G2 (EITHER AT SAME TIME OR IN PHASES)
- INTERIM DIAMOND TEAGUE PARK AND SIDEWALK ALONG POTOMAC
- NECESSARY RE-GRADING TO GET PRIVATE STREETS AND FUTURE DEVELOPMENT PARCELS OUT OF THE FLOOD PLAIN
- CONSTRUCT POTOMAC AVE, O STREET & REMAINDER OF 1 1/2 STREET
- CONSTRUCT FINAL SIDEWALKS ADJACENT TO DEVELOPED PARCELS
- CONSTRUCT TEMPORARY SIDEWALKS ON OPPOSITE SIDES OF STREET



PHASE 3

- CONSTRUCT G3
- CONSTRUCT FINAL SIDEWALK

DC WATER OCCUPIED SITES

WASHINGTON, DC AUGUST 29, 2013 ©2013 Shalom Baranes Associates, PC

FORESTCITY

LEGEND



PERMANENT IMPROVEMENTS INTERIM IMPROVEMENTS

VISION: REPOSITION A LOW-DENSITY AND IMPERVIOUS INDUSTRIAL SITE INTO A HIGH DENSITY MIXED-USE DEVELOPMENT THAT INCLUDES A NEW URBAN PARK.

SUSTAINABILITY STRATEGY:

- BUILD A COMPACT, MIXED USE AND HIGH DENSITY DEVELOPMENT ON AN URBAN INFILL SITE, CLOSE TO MULTIPLE MODES OF PUBLIC TRANSPORTATION AND ESTABLISHED INFRASTRUCTURE.
- PROTECT THE ANACOSTIA RIVER BY PROVIDING A LANDSCAPE BUFFER ALONG THE ENVIRONMENTALLY SENSITIVE RIVER'S EDGE.
- REDUCE POST-DEVELOPMENT RUNOFF FROM PRE-DEVELOPMENT LEVELS:
 - MANAGE STORM WATER BY PROVIDING GREEN ROOFS
 - INCREASE SITE POROSITY WITH LID PLANTERS AND TREE PITS
 - PROVIDE BIO-FILTRATION IN THE EXPANDED PARK
- REDUCE POST-DEVELOPMENT HEAT ISLAND EFFECT FROM PREDEVELOPMENT LEVELS:
 - GREEN ROOF
 - TREE AND LANDSCAPE PLANTINGS
 - HIGH REFLECTIVITY ROOF
- PROMOTE AUTOMOBILE INDEPENDENCE BY BUILDING A NEW COMMUNITY ON AN URBAN INFILL SITE. CLOSE TO AN EXTENSIVE AND EXPANDING NETWORK OF PUBLIC TRANSPORTATION, BICYCLE ROUTES AND A REGIONAL TRAIL.
- BUILD NEW RETAIL AND MIXED-INCOME HOUSING TO SUPPORT THE EMERGING CAPITOL RIVERFRONT NEIGHBORHOOD.

DC WATER OCCUPIED SITES



